

## Summary Local Area Report

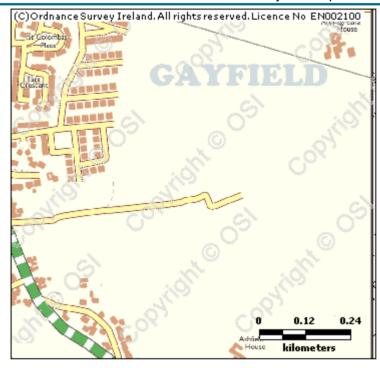
This Flood Report summarises all flood events within 2.5 kilometres of the map centre.

The map centre is in:

County: Offaly

**NGR**: N 350 232

This Flood Report has been downloaded from the Web site www.floodmaps.ie. The users should take account of the restrictions and limitations relating to the content and use of this Web site that are explained in the Disclaimer box when entering the site. It is a condition of use of the Web site that you accept the User Declaration and the Disclaimer.



**Map Scale** 1:10,112

aration and the Disclaimer.				
Map Legend				
	$\triangle$	Flood Points		
		Multiple / Recurring Flood Points		
Areas Floo		Areas Flooded		
	V	Hydrometric Stations		
	Rivers			
Lakes		Lakes		
River Catchment Area  Land Commission *		River Catchment Areas		
		Land Commission *		
		Drainage Districts *		
		Benefiting Lands *		

\* Important: These maps do

not indicate flood hazard or

flood extent. Thier purpose and scope is explained in the

## 10 Results



1. Tullamore Tullamore town August 2008

County: Offaly

Additional Information: Reports (4) More Mapped Information

Start Date: 17/Aug/2008 Flood Quality Code:2

Glossary.



2. Cloncollog Tullamore Nov 2000

County: Offaly

Additional Information: Reports (1) More Mapped Information

Start Date: 06/Nov/2000 Flood Quality Code:2



3. Tullamore Nov 2000

County: Offaly

Start Date: 06/Nov/2000 Flood Quality Code:3

Additional Information: Reports (1) More Mapped Information

Δ

4. Tullamore Jan 1993

County: Offaly

Start Date: 27/Jan/1993 Flood Quality Code:2

Additional Information: Reports (1) More Mapped Information



5. Tullamore Tullamore February 1990

County: Offaly

Start Date: 01/Feb/1990 Flood Quality Code:3

Report Produced: 10-Jul-2020 13:35

Additional Information: Reports (1) Press Archive (1) More Mapped Information



6. Tullamore Cloncollog Tullamore recurring

County: Offaly

Start Date:

Flood Quality Code:2

Additional Information: Reports (2) Press Archive (1) More Mapped Information

7. Tullamore Kilcruttin Tullamore Recurring

County: Offaly

Start Date: Flood Quality Code:3

Additional Information: Reports (1) Press Archive (1) More Mapped Information

8. Tullamore Main Street Tullamore Recurring

County: Offaly

Start Date:

Flood Quality Code:3

Additional Information: Reports (1) Press Archive (1) More Mapped Information

9. Tullamore Bogtown Tullamore Recurring

County: Offaly

Start Date:

Flood Quality Code:3

Additional Information: Reports (1) Press Archive (15) More Mapped Information



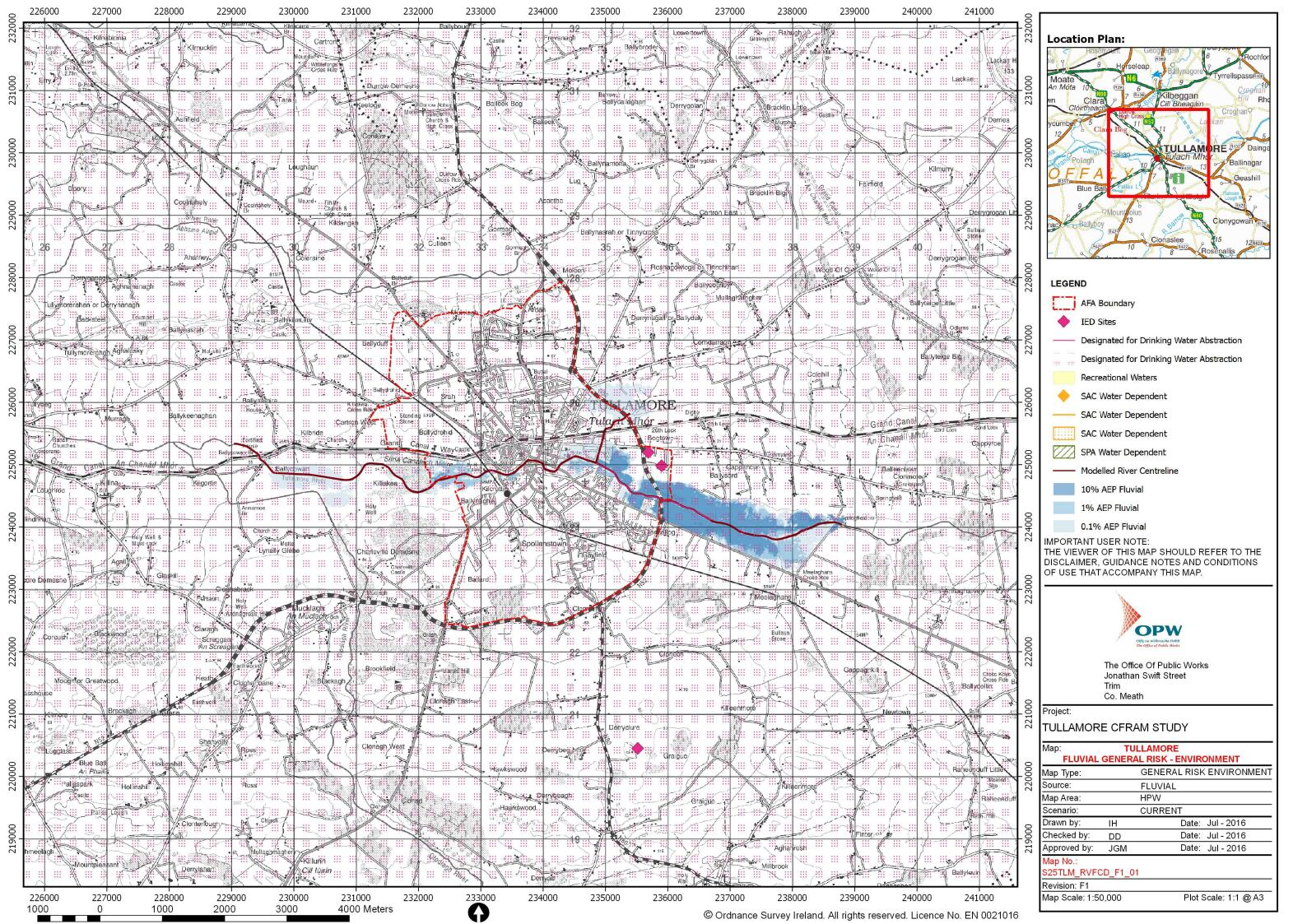
10. Spollanstown Lane, Tullamore Recurring

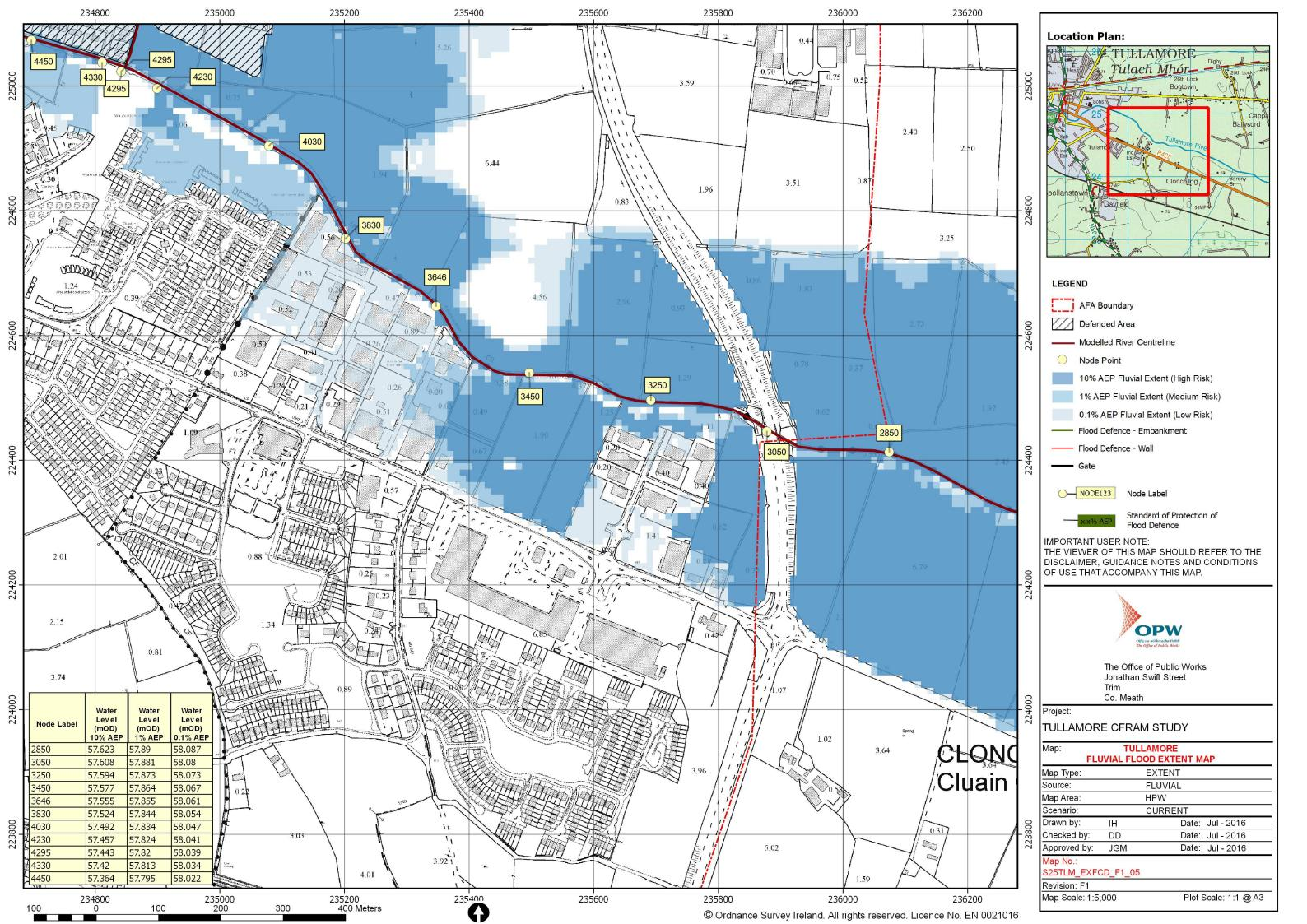
County: Offaly

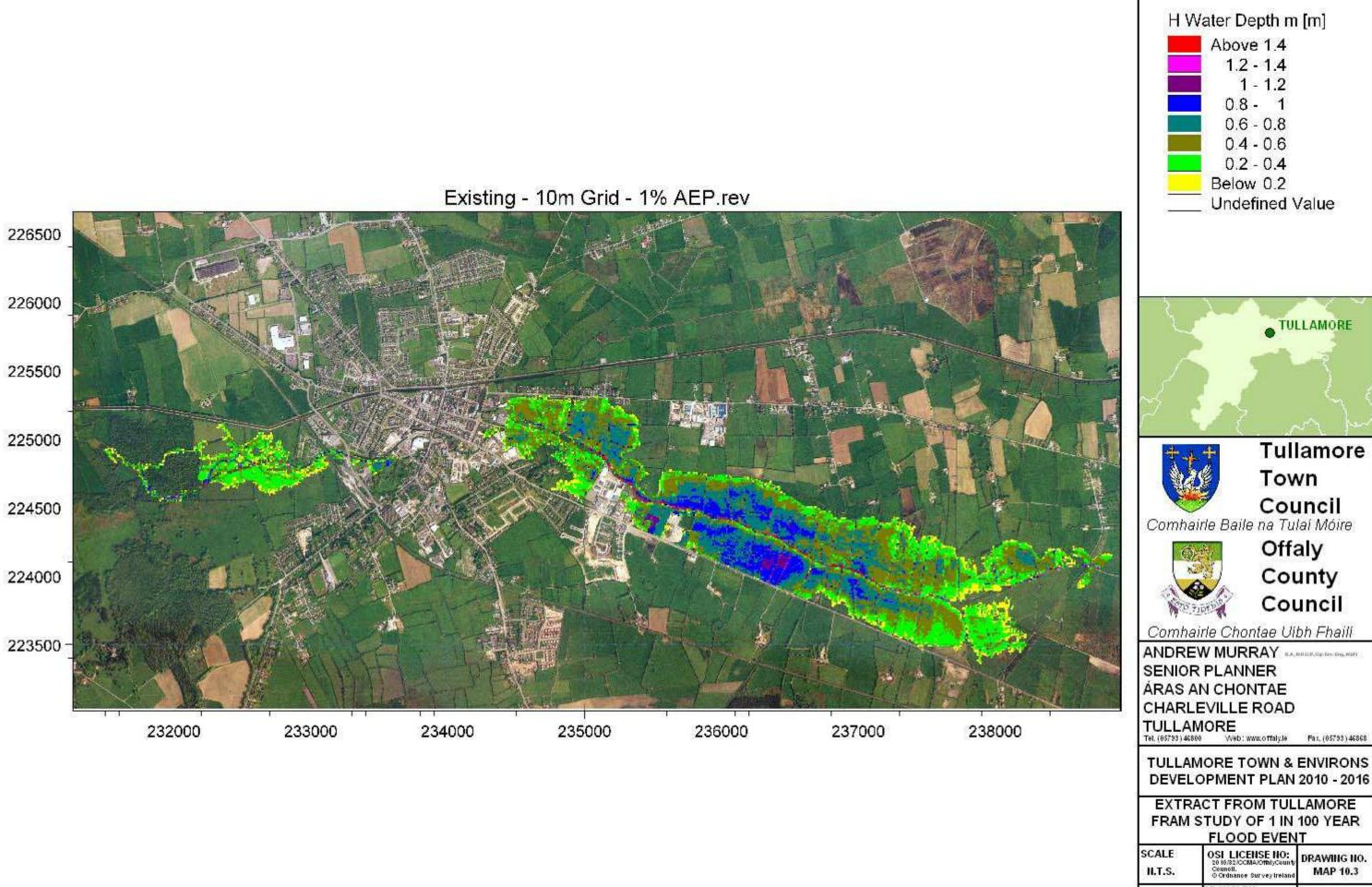
Start Date:


Flood Quality Code:4

Additional Information: Reports (1) Press Archive (1) More Mapped Information











**Tullamore** 

DEVELOPMENT PLAN 2010 - 2016

FRAM STUDY OF 1 IN 100 YEAR

N.T.S.	OSI LICENSE NO: 20 10/82/CCMA/OffalyCounty Council. © Ordnance Survey Ireland	6440 46 2
DATE JUNE 2010	DRAWN BY M. DUFFY	CHECKED A. WALSH
JUHE 2010	IVI. DOFFT	A. WALSH